ICG/PTWS XXIX 01-02, 07-08 Dec 2021, virtual, 4.3 CATAC



4.3 Tsunami Advisory Center for Central America (CATAC)

(established at INETER, Nicaragua)

Dr. Wilfried Strauch

CATAC Coordinator, INETER



Tsunami Advisory Center for Central America (CATAC)

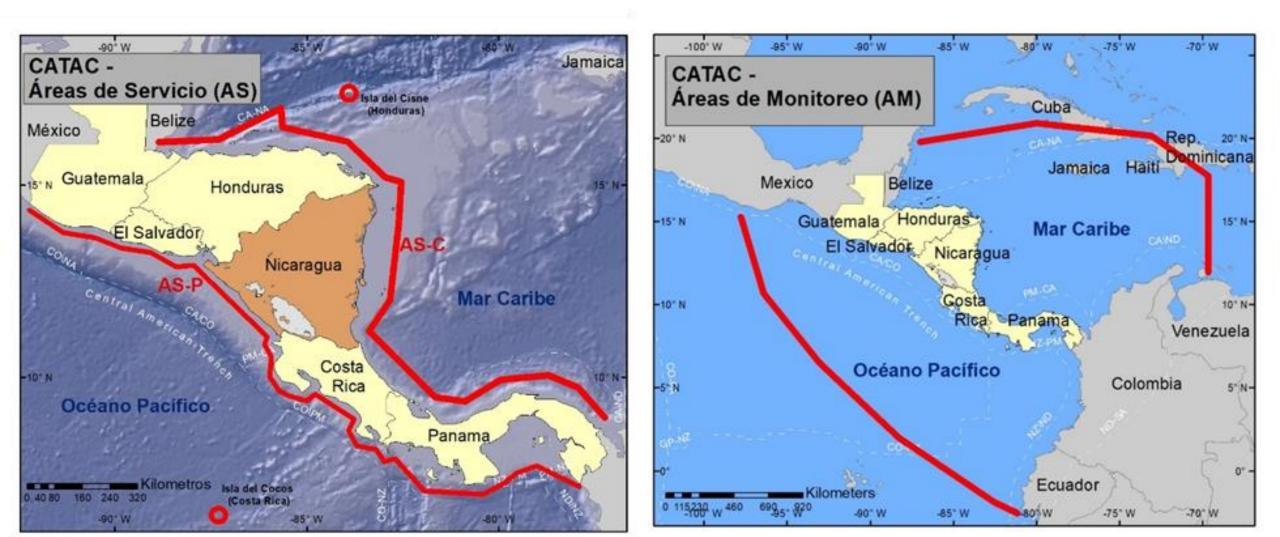
2015 Creation of CATAC accepted by ICG/PTWS, ICG Caribe EWS and IOC Assembly 2019 Completion of CATAC reinforcement project with Japan 2019 ICG/PTWS and ICG/Caribbean EWS accept experimental CATAC operation

- 300 seismic stations in Central America (+ 200 global via IRIS)
- 2 watchstander 24x7 (group of 16)
- Seismological processing (SeisComP PRO)
- Tsunami Evaluation (Database & SeisComP TOAST real time simulation)
- Initial alert message in 2 minutes after EQ
- Tsunami parameter message in less than 10 minutes after EQ

<u>Addressees</u>

- 11 monitoring/scientific institutions NTWC
- 9 civil protection agencies & 1 regional coordinating body (CEPREDENAC)

CATAC service areas and monitoring zones



Location of seismic stations in and around Central American						
countries used by CATAC, 2021	Country		Remarks			
	Guatemala INSIVUMEH	18	In development			
	Salvador/MARN	40				
	Honduras COPECO	14	Only 3 are in operation (COVID)			
And	Nicaragua INETER	140				
Parama Parama Andre An Andre Andre	Costa Rica OVSICORI	4				
and the second s	Costa Rica UCR	22	Only 10 are working (COVID ?)			
Honduras, Panama and Costa Rica should contribute more seismic stations	Panama A Rodriguez	1				

10

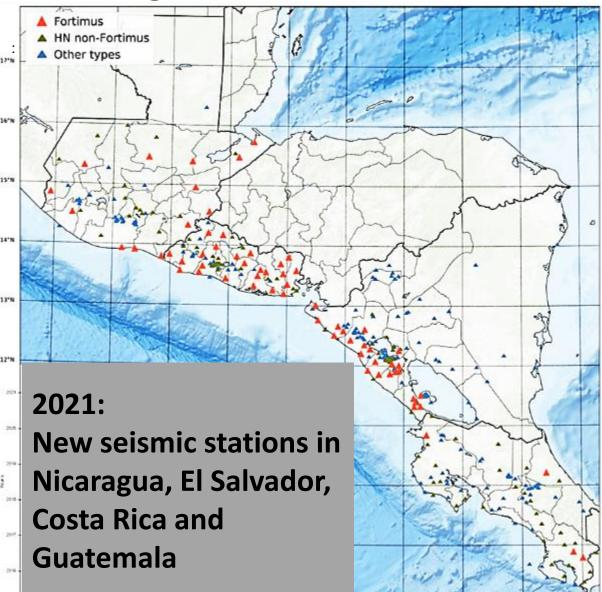
Panama

Canal

Honduras, Panama and Costa Rica should contribute more seismic stations for the optimal functioning of CATAC.

Expansion of seismic networks for earthquake and tsunami

warning



Number of Stations

New accelerographs

Schweizerischer Erdbebendienst Service Sismologique Suisse Servizio Sismico Svizzero Swiss Seismological Service



digital Fortimus installed, in cooperation with:

Confédération suisse Confederazione Svizzera

- Nicaragua (25)
- El Salvador (25),
- Guatemala (17),
- Costa Rica (4)
- Reduction of the detection and localization time of earthquakes,
- Improved quality of results,
- Possibility to calculate very fast Moment Tensor (and magnitude Mw) of strong earthquakes with local stations (not saturated).
- Creation of Shakemaps (Shakemaps)
- Seismic impact recording in major installations

- CATAC Fulfillment of capacity requirements for ICG-TSP
- Access to real time data sources and capability to produce standardized seismic/sea level parameters
- ✓ Appropriate historical database of earthquakes and tsunamis
- ✓ Maintain or have access to benchmark, pre-calculated numerical model scenarios
- \checkmark Revise advisories in light of additional seismic and sea level data
- ✓ Provide timely and effective tsunami advisories to respective NTWCs/TWFPs in CA
- Provide products in globally standard formats Simplified Regional Formats in Spanish
- ✓ Disseminate tsunami forecast information freely and timely to NTWCs/TWFPs on the GTS and Internet and all other possible means of communication - GTS in preparation
- ✓Adequate trained and experienced staff, utilities, and resources to operate functionally 24 hours per day, seven days per week (24/7)
- ✓ Adequate infrastructure and back-up facilities to continue operating during power cuts and national emergencies such as all critical equipment on 30-min UPS, generator or alternative power backup (with 1 day of back-up capability), all critical equipment operating in duplicate and all critical communications circuits with backup
- Staff should be able to communicate in English Fluency in English for 16 from 19 staff

IOC technical series 130 TSUNAMI WATCH OPERATIONS Global Service Definition Document UNESCO 2016

CATAC - TSP Performance

No.	Key Performance Indicator	Target Value	CATAC
	Earthquake Detection		
1	Elapsed time of 1st (EQ) Bulletin for TSP Area of Service	10 minutes (when no coordination required between TSPs)	2 minutes
2	Probability of Detection of EQ with basin-defined minimum magnitude threshold, in comparison with final estimate from USGS after one month	100%	100%
3	Accuracy of EQ parameters In comparison with final estimate from USGS after one month:	Magnitude: 0.3 Depth: 30 km Location: 30 km	Magnitude: 0.3 Depth: 30 km Location: 20 km
	Threat Assessment		
4	Elapsed time of Issuing first threat assessment bulletin after EQ	20 minutes (when no coordination required between TSPs)	10 minutes
5	Probability of detection of tsunamis above basin specific threat threshold	100%	100%
	Accuracy of tsunami amplitude forecasts	factor of 2	factor of 2

TSP Functional Status

No.	Key Performance Indicator	Target Value	CATAC
1	Operational 24 hours/day, seven days /week (24/7)	99%	99%
2	Notify TWFPs and NTWCs of planned major service changes	> 3 months	> 3 months
3	Notify TWFPs and NTWCs of planned major interruptions	> 3 months	> 3 months
4	Return to service after planned Interruptions	< 1 day	< 1 day
5	Return to service after unplanned interruptions in an event	<30 mlns	<30 mlns

Personnel CATAC

# First and last name	24 x7	Function / experience
¹ Dr. Wilfried Strauch	-	Advisor INETER, CATAC Coordinator
² MSc Emilio Talavera	Х	Director Seismology/CATAC
³ Virginia Tenorio	-	Director of the Central Monitoring Station, seismology, tsunami, volcanic seismology
⁴ Miguel Flores	Х	Computer science, digital systems, Seismology, Tsunami
⁵ Eng. Norwin Acosta	-	Tsunami Modeling, GIS
⁶ MSc Greyving Argüello	Χ	Seismology, Geophysics, Tsunami
⁷ MSc Amilcar Cabrera	Χ	Seismology, Mathematics, Tsunami
⁸ MSc Petronila Flores	X	Seismology, Geology, Tsunami,
⁹ MSc Martha Herrera	Х	Seismology, Electronics, Tsunami, Digital Communication, Seismometry
¹⁰ MSc Domingo J. Ñamendi	Х	Seismology, Electronics, Tsunami, Digital Communication, Seismometry
¹¹ MSc Ulbert Grillo	Χ	Seismology, Tsunami, Electronics, Digital Communication, Seismometry
¹² Fernando García	Χ	Seismology, Tsunami, Electronics, Digital Communication, Seismometry
¹³ Jaqueline Sanchez	Х	Seismology, Tsunami, Computer Science
¹⁴ Juan Carlos Guzmán	X	Seismology, Tsunami, Computer Science
¹⁵ Tec. Allan Morales	Χ	Seismometry, Tsunami, Electronics
¹⁶ Tec. Antonio Acosta	Х	Seismometry, Tsunami, Electronics
¹⁷ Ana Rodriguez	Χ	Seismology, Tsunami, GIS
¹⁸ Milton Espinoza	Х	Seismology, Tsunami, GIS
¹⁹ Wesly Rodríguez	Χ	Geophysics, Seismology, Tsunami

CATAC appreciates the Central American scientific cooperation

Institutions responsible for scientific monitoring which cooperate or which provide seismic data to CATAC

1) Nicaragua INETER, CATAC/Dirección de Sismología

For Nicaragua, CATAC acts as NTWC issuing messages to the Government of Nicaragua, the Emergency Operations Center (CODE) of the National System for Disaster Prevention, Mitigation and Response (SINAPRED) and Civil Defense of the Nicaraguan Army according to the national SOPs of Nicaragua. It is intended that, starting in 2022, INETER will directly send Earthquake and Tsunami messages to the population.

2) El Salvador Ministry of Environment and Natural Resources (MARN),

General Directorate of the Environmental Observatory (MARN-DGOA)

(3) Guatemala National Institute of Seismology, Volcanology, Meteorology and Hydrology (INSIVUMEH)

4) Honduras Permanent Contingency Commission (COPECO). COPECO has a scientific section and maintains the seismic network of the country. UNAH University cooperates and has some stations.

a) Tsunami Monitoring Room of the National University (SINAMOT) (5) **Costa Rica** b) OVSICORI c) UCR

6) **Panama** a) Panama Canal,

b) Institute of Geosciences of the University of Panama (IGC-UPA).

c) Ángel Rodríguez,


CATAC, Processing and Alert Room



. CATAC, Situation and meeting room



Watchstanders



The seismologists of the 24x7 service review the automatic results and perform manual processing. They must publish the initial seismological products within 2 minutes after the earthquake occurs. The tsunami assessment based to be published in less than 10 minutes after the earthquake.

Main Systems for CATAC operations

• **SeisComP** (GFZ, GEMPA – Germany)

- \odot Automatic seismic processing
- $\ensuremath{\circ}$ Interactive seismic processing
- \circ Calculation of the Momentum Tensor from which the Magnitude Mw is derived
- Sending seismological and tsunami messages (on seismological basis)
- Tsunami database with pre-calculated solutions

• TOAST

- \circ Numerical tsunami simulation
- Sending of simulation product messages, arrival times and amplitudes
- \odot Processing of tide gauge records



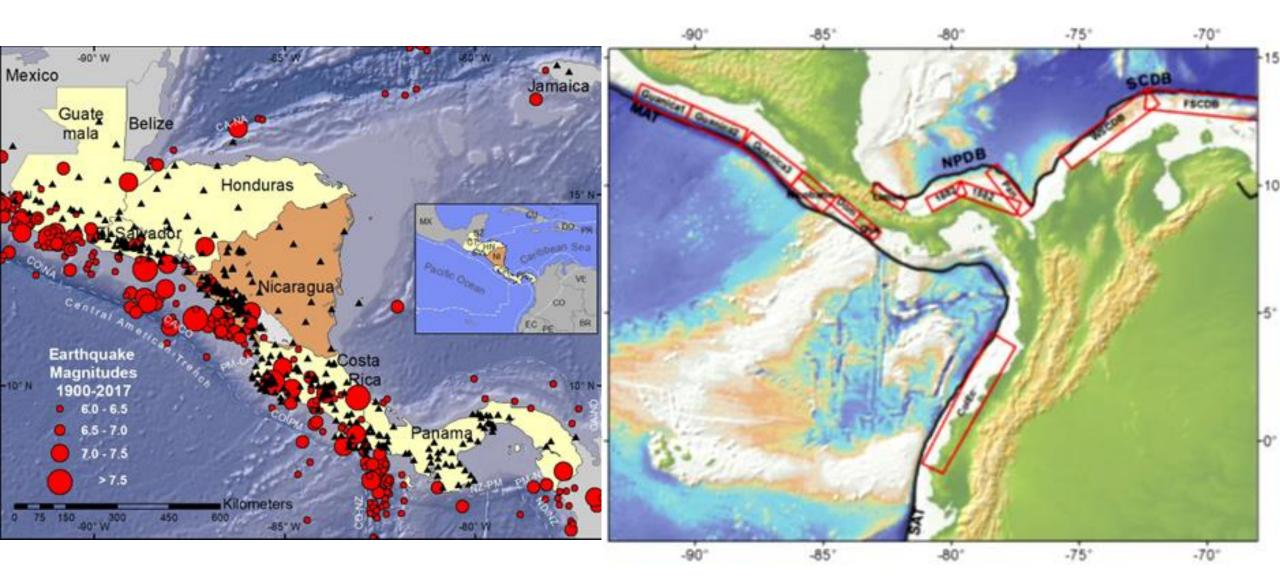
TsunamiGenic Potential adopted by CATAC based on seismological parameters

Magnitude (Mw)	Tsunami Potential Description	
4.5 ≤ M _w ≤ 7.0	There is no tsunami threat from this earthquake.	
7.1 ≤ M _w ≤ 7.5 and under the sea; and depth less than 100km	Possibility of a destructive local tsunami confined to distances of 100-300 km from the epicenter.	
M ≥7.6 _w and under the sea; and depth less than 100km	Possibility of a destructive tsunami all along the coast	

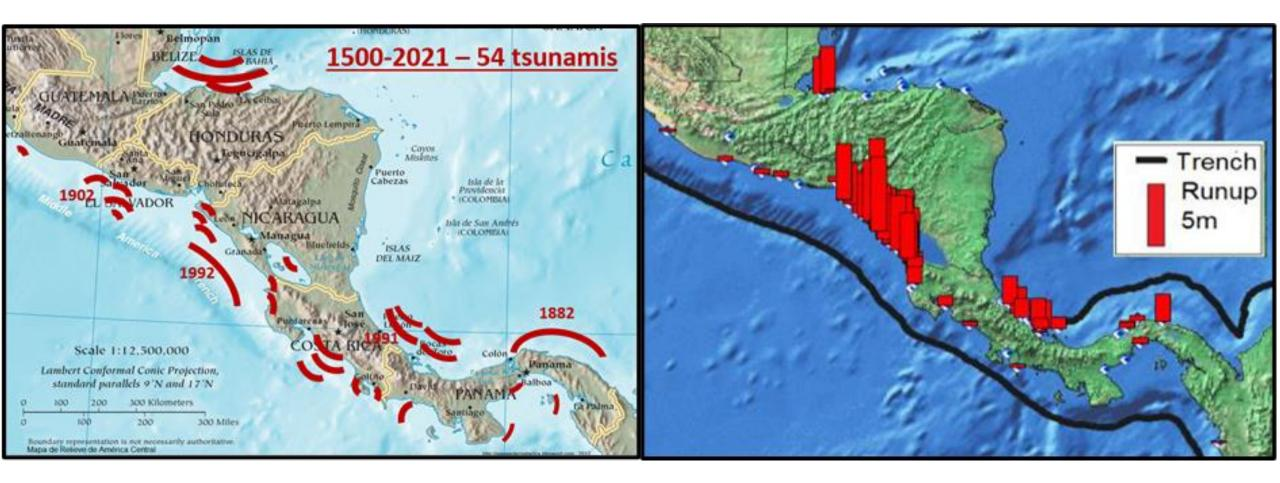
Criteria adopted by CATAC

Type of Newsletter	Message	Criteria	Content	Time
Seismological	Early Warning Earthquake Early Warning	ML 4.5 and above	Location, depth and magnitude Predicted intensities	Less than 0.5 min
information	Seismological message	ML 4.5 and above	Location, depth and magnitude, Observed intensities	1-2 min
Tsunami Information	Only one bulletin	ML 6.0-6.4 ; or underground; o depth≥100km	Earthquake parameters and declaration No tsunami hazard	1-2 min
intormation	Only one bulletin if no minor reportable waves observed	MW 6.5-6.9	Earthquake parameters (Magnitude Mw) and 'No Tsunami Hazard' statement	5-10 min
Tsunami Hazard Message	Bulletin with quantitative prediction	Mw 7.0 and above	Earthquake parameters and quantitative prediction of hazard level and estimated time of arrival (ETA).	5-10 min
	Supplementary with comments	Complex earthquakes, Mega earthquake, Tsunamis for which amplitudes are predicted to increase after several hours.	Earthquake parameters, quantitative prediction and tide gauge observations	When there is a revision of the earthquake or tsunami prediction, or of observations

Seismic catalogues and tsunami source descrptions



Historical tsunami data base



CATAC progress in the pilot phase of operations from 2019 to 2021.

An experimental introductory and familiarization period of about 2 years duration, 2019-2021, was conducted. During this time, only seismological messages were routinely sent. Tsunami advisory was conducted in a less formal manner via social media communications with alert recipients in the region immediately after the earthquake. In the experimental phase, CATAC achieved the following advances:

The 24x7 shift staff was doubled, employing 2 people per shift. Staff was trained, especially the 8 new people on the shift that INETER additionally assigned for the 24x7 service.

The accuracy and speed of earthquake and tsunami processing in general was improved. Experience was gained with the processing of strong earthquakes that occurred in the region: 5 earthquakes with magnitudes greater than M=7; 8 earthquakes with magnitudes between 6.5 and 7, and a large number of earthquakes with M less than 6.5.

Areas have been identified where local tsunamis can impact in less than 10 minutes after the earthquake or tsunami generation. Thus, CATAC was dedicated to accelerate the processing of earthquakes and tsunamis. To reduce the processing time and improve the reliability of the products, a series of concrete measures were taken:

The seismic networks in Nicaragua, El Salvador, and Guatemala were greatly densified through the EWARNICA project with Switzerland, while improving the accuracy of earthquake locations. With the CATAC earthquake early warning methods, CATAC obtains a first location and magnitude of the earthquakes occurring in Central America within a few seconds after the start of the event and also accelerated the calculations of the Moment Tensor and the Mw magnitude.

CATAC finalized the **development of the tsunami database**, which yields tsunami parameters within a few seconds after establishing earthquake parameters.

Moment Tensor calculation was optimized (with the SCAUTOMT and SCMTV modules of SeisComP), allowing the use of data from **accelerographic stations** that are not saturated by strong shaking near the epicenter. Results - **in less than 10 minutes** the focal parameters of the earthquake and the Mw magnitude, which accelerates the tsunami simulation in real time and the generation of tsunami products.

CATAC optimized the configuration of the TOAST module for tsunami simulation in its SeisComP system.

CATAC also worked to improve the rapid dissemination of products in Nicaragua and the other Central American countries. It cooperated with various foreign (especially Switzerland, Japan, Central American countries) and national to develop and introduce in practice methods for mass dissemination of earthquake and tsunami warning messages. In Nicaragua, the dissemination of messages via digital television has already started. Through the EWARNICA project, CATAC also promoted the application of this method in other countries of the region in the coming years.

In Nicaragua, 40 additional sirens were installed in communities along the Caribbean coast. Together with the 60 sirens already in place since 2015 Nicaragua now has a total of 100 of these devices for tsunami warning and other emergencies. Thus, the vast majority of the entire population under tsunami danger can receive CATAC warnings by this means. The installation of sirens has also begun in the other Central American countries.

CATAC has also worked on the development of other methods for sending messages to the population through social networks, smart phone applications and direct communication between computers. An **experimental phone application** developed by CATAC allows the user located in a community on the Pacific coast to know the status of the tsunami warning and evacuation routes.

- **CATAC established its website catac.ineter.gob.ni** and continues to develop it. This site provides information on earthquakes and tsunamis for the target audience of CATAC products as well as for the general public.
- CATAC in cooperation with ETHZ/Switzerland developed the Shakemaps website (http://shakemapcam.ethz.ch/) of strong earthquakes recorded by CATAC that shows the impact of earthquakes which is important when assessing the situation of the coastal population after an event.
- As CATAC can be temporarily affected by adverse circumstances and lose its ability to work partially or completely, a closer cooperation with MARN/El Salvador was developed with the objective of having MARN act as a backup for CATAC.
- CATAC with other seismological institutions in Central America is preparing the **new KUK-AHPAN project together with Spanish Universities.** The project aims to investigate in the coming years the seismic hazard and crustal structure in northern Central America. Particular studies were proposed that will have beneficial results in the medium term for the tsunami warning theme, for example: a regional model of seismic velocities, improvement of the seismic monitoring of Honduras.
- CATAC is preparing the use of GPS/GNSS in the process of seismological monitoring and characterization of large earthquakes. In 2021, Nicaragua established real-time transmission of high frequency data sampling from 25 GPS/GNSS stations to CATAC, retransmitted these data to UNAVCO and is working to implement software that allows the data to be used routinely.

CATAC is aiming to guarantee its sustainability and impact:

- Documentation was elaborated to facilitate integration of CATAC and the earthquake warning system at the adecuate level in INETER's institional structure to ensure sustainability according to the proposals of the joint project with JICA.
- Inlcuding requsts to government of Nicaragua, Sinapred and CEPREDENAC promote CATAC's integration into the SICA system as a regional early warning agency.
- Adressing the CA countries, to share through the relevant scientific institutions, among themselves and with CATAC data in sufficient quality and quantity for the rapid processing of earthquakes and tsunamis from seismic, accelerographic, tide gauges and GNSS stations.
- Adressing the scientific institutions relevant to seismology and tsunami in CA increase their level of cooperation and integration to take optimal advantage of all capabilities.
- Adressing the civil protection agencies of the CA countries to take advantage of the new forms of alert dissemination to make alerts based on CATAC's advisory quickly to the population at risk.
- That joint seismology studies be conducted to improve seismic wave velocity and attenuation models within the frame of regional and international projects

CATAC in concordance with the decision of the ICG/PTW-WG-CA in its meeting on Nov 15, 2021 requests ICG/PTWS :

• To admit the start of CATAC's full functionality as of January 17, 2022.